	Description	Date
	British Cycling Guidance for Risk Assessment	01/05/2013
0.00	Adverse Weather Policy	
0.10	Risk Assessment for Newbury Road Club including separate tabs for:	28/07/2020
	Section 1 - risk assessments for specific start locations	
	Section 2 - general risk assessment for rides	
	Section 3 - COVID risk assessments (not current)	
	Section 4 - Adverse Weather Policy	
0.20	Updated following first review (Group Organisers and selected Club riders)	29/07/2020
1.00	As approved for Pilot Rides 2nd August 2020	01/08/2020
1.01	Add start points for Newbury Marketplace. Added ID12 Cafe Selection in Covid	04/08/2020
	Assessment (which had been included in pilot ride, but not captured in this risk	
	assessment). ID4 in Ride Assessment was a duplicate (ID1), and has been replaced	
	with requirement to check for minor's during pre-registration	
1.02	Added start points for Pelican Lane, Newbury	08/12/2020
1.03	Added 'special' start points at Pizzahut, Retail Park, Newbury and Acland Hall,	28/9/2020
	ColdAsh	
1.04	Added Warf Street Car Park as alternative start location for overspill rides in Market	6/12/2020
	Place	
1.05	Added Burford Car Park and Southampton / Isle Of White to risk assessment.	1/3/2021
	Updated assessments to refer to Spond for registration to events.	
1.06	Added Alresford and East Meon car parks for the South Downs rides.	12/04/2021
1.07	Stratford Park Car Park added for the Severn Bore ride	27/04/2021
1.08	Added Bury Lane Car Park, West Ilsley for off road cycle.	27/04/2021
2.00	Reviewed and revised to include slight changes to reflect latest Spond setup and	04/07/2023
	first aid training. REMOVED staggered start times imposed to meet Covid	
	restrictions and set recommended group size to 8 riders (in line with Club policy).	
	Sections now have indexing:	
	Section 1.x - risk assessments for specific start locations	
	Section 2.x - general risk assessment for rides	
	· I	
	Section 3.x - COVID risk assessments (not current)	
	Section 3.x - COVID risk assessments (not current) Market Place - Sunday mornings	
	Market Place - Sunday mornings	
	Market Place - Sunday mornings Pelican Lane - Midweek daytime rides	
	Market Place - Sunday mornings Pelican Lane - Midweek daytime rides The Wharf - Midweek Evening Rides	
	Market Place - Sunday mornings Pelican Lane - Midweek daytime rides The Wharf - Midweek Evening Rides Blue Coat Thatcham - Training Rides	
	Market Place - Sunday mornings Pelican Lane - Midweek daytime rides The Wharf - Midweek Evening Rides Blue Coat Thatcham - Training Rides Donnington Car Park opposite Castle Pub - off-road rides	
2.01	Market Place - Sunday mornings Pelican Lane - Midweek daytime rides The Wharf - Midweek Evening Rides Blue Coat Thatcham - Training Rides Donnington Car Park opposite Castle Pub - off-road rides Hermitage Village Hall Car Park - off-road rides Added Burghclere Sports and Social Club - for Test Valley 100	23/08/2023

Adverse Weather Policy

Rides should be cancelled when Amber or Red weather warnings are issued locally.

These warnings may relate to high wind or named storm but also extreme temperatures either sub-zero or high around and above 30 degrees mindful of humidity levels.

Yellow warnings are issued more frequently and may still lead to cancellation of rides.

Icy roads are a concern even if temperatures have risen in the morning.

High levels of surface water or Flood or Low visibility due to Fog particularly in Thames Valley are also concerns.

Riders may still choose to ride when Club ride is cancelled but must be aware they are not riding as a club ride.

Cancellation can be avoided where changes are made to start time or route that adequately mitigate the prevailing road conditions.

Ideally any such changes should be made or alerted up to 7pm in the evening prior to the ride.

Risk Assessment - Newbury Market Place

Date of initial Assessment:


04-Aug-20

When completing this form you must complete sections 1a, 1d, 1e and 2a, and either section 1b or 1c prior to your first session. You must complete section 2b (by dating and initialling the relevant box) prior to every session. The entire Risk Assessment Form should be reviewed at appropriate regular intervals (eg six monthly).

- 1) Start Location a new start location for an event e.g. Burford Car Park, will REQUIRE a new risk assessment to be completed. These will form the basis for Approved start locations for the club.
- 2) The following will be DELEGATED to the pre-registration process, event communications and attendance registration processes (SPOND):
- All attendees MUST have pre-registered their details and In Case of Emergency contact (ICE) with SPOND so they are available to Ride Leaders/Organisers.
 - The number of attendees and their names will be available from the event registration details
 - The Ride Leader will be able to identify Minors and their Guardians from the event registration details
 - The destination, digital route(s) and choice of cafe stop(s) to support size / number of groups will be published in the event
- Allocation of Riders to separate sub-groups and/or start points/times (to meet prevailing e.g. COVID regulations) will be communicated prior to the ride departing
- 3) On the day communication to attendees prior to the departure will be via SPOND our event management App. Ride leaders will be able to advise attendees of likely risks, changes to weather, changes to route, cafe, road works etc on the day, or to advise attendees to take extra precautions (food, clothing, suncream etc).
- 4) Ride Leaders will split Large groups into subgroups of approximateley 8 or less riders before departure, each with a nominated Ride Leader
- 5) Any guests (non-members) will be asked to pre-register via SPOND to join a ride event, although it is accepted that some guests may occassionally turn

1a Club Official and	Riders					
Name of	Various distance and grade of Club Rides (e.g. 30 mile green, 45 mile blue and/or 60 mile red/black) will start from the Market					
Activity:	Place Each Club Ride will be a circular route following tarmacked roads with optional café stop and then returning to Newbury.					
Date / Time	Sunday Mornings	Start	The Marketplace		Generally too busy midweek or	
of activity	9.00am for all rides	Location			Saturdays	
Club Ride Group:	Available within Spond					
No Riders:	Available within Spond	Ability:	Various dependent on length / pace of ride, with individuals asked to select a ride within their capabilities.	Any Minors?	Minors only allowed on rides when accompanied by parent / guardian	
Club Official Managing Activity:	Club Ride Organiser / Ride Leader on the day	Tel No:	Available within Spond	Minor Name(s)	Available within Spond, together with Guardian details	

1b Route	
Description/	The Marketplace, near The Old Town Hall, Newbury RG14 5AA: As there are monthly farmers markets at the venue, the start
location start:	points are on the northern and western sides of the Marketplace. Approved start points are in front of: A) Town Hall, B) Nat West
	Bank, C) Turkuaz, D) Cancer Research UK, E) Outside Zizzi building (further south along Market Place, from Triangle Travel), and
	support social distancing of groups if required (see picture).
	Each of the Ride Groups (e.g. 30 mile green, 45 mile blue or 60 mile red / black grade rides) will have separate destinations and
	cafe stops, with detailed routes published defining expected distance, elevation gained and average target cycling speed.
	Participants will be asked to pre-register their intent to join a particular Ride Group, and each Ride Group will be split into sub-
	groups of the recommended group size (generally 8 or less). Based on total numbers for a destination, a cafe will be chosen that is



Approximate	Proposed route distances will be published as part of pre-registration event details
length	
Approximate Height	Elevation gained will be typically 1% of ride distance, which for a 30k ride is c300m, 70k ride is c700m and 100k is c1000m
Gained	
Other potential	Club Riders should take extra care when approaching pedestrians, horses, tractors, other slow moving vehicles, cars etc.
users of route:	
Consideration of	N/A
previous risk ass	
Emergency	This could be to the specified emergency contact and/or emergency services. The club recommends use of What3Words and/or
Communication	GPS coordinates to confirm location to emergency services.

1c Venue - to be completed if activity is occuring at a venue.						
Venue Name /	Marketplace, near The Old Town Hall, Newbury RG14 5AA is the primary start location for Newbury Club Rides					
Venue Contact	This will be the Club Ride Organiser - published before the specific ride date on the Ride Group lists					
Obtained and	1. Health and Safety Policy N/A 2. Normal Op Procedures N/A					
reviewed venue:	3. Emergency Op Procedures N/A					
Consideration of	N/A					
previous risk ass						
Location Toilets	Nearest Public Toilets are at Wharf St / Warf Rd junction.					
Location of Changing	N/A Individuals should wear appropriate clothing for activity/distance and should take into					
Rooms	account any forecast weather conditions.					
Location of nearest	All Riders should carry a mobile phone (if they have one), so that there is always at least one person able to make a call to the					
Telephone & how to	emergency contact for a rider or to the emergency services (if required). The ride organiser should have a copy of the emergency					
dial out	contact list.					

1d First Aid								
Name of First Aider	Name of First Aider There will be no formal first aiders on Club Rides, although many Ride Leaders have Tel No.							
,	•	nsored First Aid traini r of the group should	, ,	first aid kit). If there is an ency Services (as				
First Aid Kit	Available	No	Location:	N/A				

1e Person Conducting the Risk Assessment					
Date of risk	04-Jul	-23			
Name	Newbury Road Club	Ride Organiser for event	Tel No.		
Signature			Date:		

The key variables associated with the risk assessment and the way in which they will be dealt with are as follows:

- 1) Start Location a new start location for an event e.g. Burford Car Park, will REQUIRE a new risk assessment to be completed. These will form the basis for Approved start locations for the club.
- 2) The following will be DELEGATED to the pre-registration process, event communications and attendance registration processes (SPOND):
 - All attendees MUST have pre-registered their details and In Case of Emergency contact (ICE) with SPOND so they are available to Ride Leaders/Organisers.
 - The number of attendees and their names will be available from the event registration details
 - The Ride Leader will be able to identify Minors and their Guardians from the event registration details
 - The destination, digital route(s) and choice of cafe stop(s) to support size / number of groups will be published in the event
 - Allocation of Riders to separate sub-groups and/or start points/times (to meet prevailing e.g. COVID regulations) will be communicated prior to the ride departing
- 3) On the day communication to attendees prior to the departure will be via SPOND our event management App. Ride leaders will be able to advise attendees of likely risks, changes to weather, changes to route, cafe, road works etc on the day, or to advise attendees to take extra precautions (food, clothing, suncream etc).
- 4) Ride Leaders will split Large groups into subgroups of approximateley 8 or less riders before departure, each with a nominated Ride Leader
- 5) Any guests (non-members) will be asked to pre-register via SPOND to join a ride event, although it is accepted that some guests may occassionally turn up without pre-registering, and in this instance the Ride Leader will ask for their contact and ICE details before they join the ride (and they will subsequently be invited to join SPOND before fitting rides)

1a Club Official and Riders						
Name of Activity:	Various distance and grade of Club Rides (e.g. 30 mile green, 45 mile blue and / or 60 mile red/black) will start from the Wharf Road Car Park Each Club Ride will be a circular route following tarmacked roads with optional café stop and then returning to Newbury.					
Date / Time of activity	Midweek Evening Rides 6.00/6.30pm rides	Start Location	Newbury Wharf, Wharf Road, Newbury		Less busy start location for other than Sunday mornings	
Club Ride Group:	Available within Spond					
No Riders:	Available within Spond	Ability:	Various dependent on length / pace of ride, with individuals asked to select a ride within their capabilities.	Any Minors?	Minors only allowed on rides when accompanied by parent / guardian	
Club Official Managing Activity:	Club Ride Organiser / Ride Leader on the day	Tel No:	Available within Spond	Minor Name(s)	Available within Spond, together with Guardian details	

1b Route

Description/ location start: The Wharf, south of Canal and just east of Wharf Road, Newbury RG14 5AU: Suitable for Sunday Morning or Evening rides as car park is empty and canal path is quiet. Note Wharf Road is single file for Buses, Taxis, Cycles and Pedestrians over the river with traffic lights. At other times this car park can be busy. The start points are near A) The Tea Shop, B) The Canal Grass verge, C) The Library/Canal footpath junction, D) The Library car park and support social distancing of groups if required (illustration 2)

Depending on the event there may be more than one Ride Group with varying intended ride difficulty e.g. 30 mile green, 45 mile blue or 60 mile red / black grade rides. Participants will be asked to pre-register their intent to join a specific ride Group via SPOND, and each Ride Group will be split into sub-groups of the recommended group size (generally 8 or less). Based on total numbers for a destination, a cafe will be chosen that is large enough for the group, or if necessary more than one cafe will be chosen.





Approximate length

Proposed route distances will be published as part of pre-registration event details

Approximate Height Gained	Elevation gained will be typically 1% of ride distance, which for a 30k ride is c300m, 70k ride is c700m and 100k is c1000m
Other potential	Club Riders should take extra care when approaching pedestrians, horses, tractors, other slow moving vehicles, cars etc.
users of route:	
Consideration of	N/A
previous risk ass	
Emergency	This could be to the specified emergency contact and/or emergency services. The club recommends use of What3Words and/or GPS coordinates to
Communication	confirm location to emergency services.

1c Venue - to be com	pleted if activity is occuring at a venue.					
Venue Name /	The Wharf, south of Canal and just east of Wharf Road, Newbury RG14 5AU					
Venue Contact	This will be the Club Ride Organiser - published before the specific ride date on the Ride Group lists					
Obtained and	1. Health and Safety Policy N/A 2. Normal Op Procedures N/A					
reviewed venue:	3. Emergency Op Procedures N/A					
Consideration of	N/A					
previous risk ass						
Location Toilets	Nearest Public Toilets are at Wharf St / Warf Rd junction.					
Location of Changing	N/A Individuals should wear appropriate clothing for activity/distance and should take into account any					
Rooms	forecast weather conditions.					
Location of nearest	All Riders should carry a mobile phone (if they have one), so that there is always at least one person able to make a call to the emergency contact for a					
Telephone & how to	rider or to the emergency services (if required). The ride organiser should have a copy of the emergency contact list.					
dial out						

1d First Aid	1d First Aid						
Name of First Aider	There will be no formal fi	here will be no formal first aiders on Club Rides, although many Ride Leaders have Tel No.					
(if available)	attended NRC sponsored	attended NRC sponsored First Aid training (and may carry a first aid kit). If there is an					
	ncident a member of the group should contact the Emergency Services (as						
	appropriate).						
First Aid Kit	Available	No	Location:	N/A			

1e Person Conducting the Risk Assessment					
Date of risk	04-Jul-23				
Name	Newbury Road Club	Ride Organiser for event	Tel No.		
Signature			Date:		

- 1) Start Location a new start location for an event e.g. Burford Car Park, will REQUIRE a new risk assessment to be completed. These will form the basis for Approved start locations for the club.
- 2) The following will be DELEGATED to the pre-registration process, event communications and attendance registration processes (SPOND):

 All attendees MUST have pre-registered their details and In Case of Emergency contact (ICE) with SPOND so they are available to Ride
- Leaders/Organisers.
 - The number of attendees and their names will be available from the event registration details

 - The Ride Leader will be able to identify Minors and their Guardians from the event registration details The destination, digital route(s) and choice of cafe stop(s) to support size / number of groups will be published in the event
- Allocation of Riders to separate sub-groups and/or start points/times (to meet prevailing e.g. COVID regulations) will be communicated prior to the
- 3) On the day communication to attendees prior to the departure will be via SPOND our event management App. Ride leaders will be able to advise attendees of likely risks, changes to weather, changes to route, cafe, road works etc on the day, or to advise attendees to take extra precautions (food, clothing, suncream etc).
- 4) Ride Leaders will split Large groups into subgroups of approximateley 8 or less riders before departure, each with a nominated Ride Leader
- 5) Any guests (non-members) will be asked to pre-register via SPOND to join a ride event, although it is accepted that some guests may occassionally turn


1a Club Official and	Riders				
Name of Activity:	Midweek daytime Club Rides from Pelican Lane Each Club Ride will be a circular route following tarmacked roads out to a destination / café stop and then returning to Newbury.				
Date / Time of activity	Tues / Thurs Mornings 9.30am Available within Spond	Start Location	Pelican Lane, Newbury		Less busy start location for days other than Sunday mornings
Club Ride Group:	Available within Spond				
No Riders:	Available within Spond	Ability:	Various dependent on length / pace of ride, with individuals asked to select a ride within their capabilities.	Any Minors?	Minors only allowed on rides when accompanied by parent / guardian
Club Official Managing Activity:	Club Ride Organiser / Ride Leader on the day	Tel No:	Available within Spond	Minor Name(s)	Available within Spond, together with Guardian details

1b Route	
Description/ location start:	Pelican Lane, near The British Legion, Newbury RG14 1NP: This is a quiet location away from the busy town centre. Approved start points are outside the north-east corner of the car park, on Pelican Lane; see labelled start points: A) British Legion end of car park, B) across road outside British Legion, and C) Cross Keys end of car park near pay machines and support social distancing of groups if required (see picture). Riders should be advised to keep social distance from pedestrians approaching the pay machines (as appropriate).
	At 9.30AM the car park is quiet, but it is still near the exit of a car park, so riders must take care and be aware of cars coming and going. However, the locations are on paved areas and provide sufficient space for social distancing.
	Depending on the event there may be more than one Ride Group with varying intended ride difficulty e.g. 30 mile green, 45 blue or 60 mile red / black grade rides. Participants will be asked to pre-register their intent to join a specific ride Group via SPOND, and each Ride Group will be split into sub-groups of the recommended group size (generally 8 or less). Based on total numbers for a
Approximate length	Proposed route distances will be published as part of pre-registration event details
Approximate Height Gained	Elevation gained will be typically 1% of ride distance, which for a 30k ride is c300m, 70k ride is c700m and 100k is c1000m
Other potential users of route:	Club Riders should take extra care when approaching pedestrians, horses, tractors, other slow moving vehicles, cars etc.
Consideration of previous risk ass	N/A
Emergency	This could be to the specified emergency contact and/or emergency services. The club recommends use of What3Words and/or
Communication	GPS coordinates to confirm location to emergency services.

1c Venue - to be com	pleted if activity is occuring at a venue.				
Venue Name /	Pelican Lane, near The British Legion, Newbury RG14 1NP				
Venue Contact	This will be the Club Ride Organiser - published before the specific ride date on the Ride Group lists				
Obtained and	Health and Safety Policy N/A 2. Normal Op Procedures N/A				
reviewed venue:	3. Emergency Op Procedures N/A				
Consideration of	N/A				
previous risk ass					
Location Toilets	None				
Location of Changing	N/A Individuals should wear appropriate clothing for activity/distance and should take into				
Rooms	account any forecast weather conditions.				
Location of nearest	All Riders should carry a mobile phone (if they have one), so that there is always at least one person able to make a call to the				
Telephone & how to	emergency contact for a rider or to the emergency services (if required). The ride organiser should have a copy of the emergency				
dial out	contact list				

1d First Aid						
Name of First Aider	There will be no form	al first aiders on Clu	b Rides, although ma	ny Ride Leaders have Tel No.		
(if available)	attended NRC sponso	attended NRC sponsored First Aid training (and may carry a first aid kit). If there is an				
	incident a member of the group should contact the Emergency Services (as					
	appropriate).					
First Aid Kit	Available	No	Location:	N/A		

1e Person Conductin	g the Risk Assessment			
Date of risk	04-Jul-23			
Name	Newbury Road Club	Ride Organiser for event	Tel No.	
Signature			Date:	



- The key variables associated with the risk assessment and the way in which they will be dealt with are as follows:

 1) Start Location a new start location for an event e.g. Burford Car Park, will REQUIRE a new risk assessment to be completed. These will form the basis for Approved start locations for the club.

 2) The following will be DELEGATED to the pre-registration process, event communications and attendance registration processes (SPOND):
- All attendees MUST have pre-registered their details and In Case of Emergency contact (ICE) with SPOND so they are available to Ride Leaders/Organisers.

 - The number of attendees and their names will be available from the event registration details
 The Ride Leader will be able to identify Minors and their Guardians from the event registration details
- The destination, digital route(s) and choice of cafe stop(s) to support size / number of groups will be published in the event
 Allocation of Riders to separate sub-groups and/or start points/times (to meet prevailing e.g. COVID regulations) will be communicated prior to the ride departing
- 3) On the day communication to attendees prior to the departure will be via SPOND our event management App. Ride leaders will be able to advise attendees of likely risks, changes to weather, changes to route, cafe, road works etc on the day, or to advise attendees to take extra precautions (food, clothing, suncream etc).
- 4) Ride Leaders will split Large groups into subgroups of approximateley 8 or less riders before departure, each with a nominated Ride Leader 5) Any guests (non-members) will be asked to pre-register via SPOND to join a ride event, although it is accepted that some guests may occassionally turn

1a Club Official and						
Name of	Off- road cycle - this location is well positioned for Snellsmore Common and local Brideways / Byeways					
Activity:						
Date / Time	As specified in SPOND	Start	Donnington, Newbury RG14 3AA			
of activity		Location	-			
Club Ride Group:	Available within Spond	Approx 25				
		Miles				
No Riders:	Available within Spond	Ability:	Dependent on length and pace of ride.	Any	Minors only allowed on rides	
			Groups selected on expected and known	Minors?	when accompanied by parent /	
			abilities.		guardian	
Club Official	Club Ride Organiser / Ride	Tel No:	Available within Spond	Minor	Available within Spond, together	
Managing Activity:	Leader on the day			Name(s)	with Guardian details	

Description/ location start:	Donnington, Newbury RG14 3AA: This is a free car park opposite The Castle Pub, Donnington. It is generally quiet in the evenings and off the main B4494 (near the western end of Love Lane)
iocation start.	on the man of 15 files, the flestern and of core cone,
	This start point is close to the byway up to Donnington Castle and is suitable for routes out towards Snellsmore Common.
	The Car Park could support social distancing in future (if required)
	There may be more than one Ride Group. Participants will be asked to pre-register their intent to join a the ride via SPOND, and each
	Ride Group will be split into sub-groups of the recommended group size (generally 8 or less).
Approximate length	Proposed route distances will be published as part of pre-registration ride details in Spond.
Approximate Height	Elevation gained will be be higher than a normal road cycle as this does take in climbs up and over the Ridgeway. Typically this is
Gained	greater than 1% of distance.
Other potential	Club Riders should take extra care when approaching pedestrians, horses, tractors, other slow moving vehicles, cars etc.
users of route:	
Consideration of	This is an off-road event, although it does take in some short sections of road. The Ridgeway is a popular destination for many people
previous risk ass	including horse riders and walkers with dogs. Dogs are sometimes off leads and greater care should be exercised due to their
Emergency	This could be to the specified emergency contact and/or emergency services. The club recommends use of What3Words and/or GPS
Communication	coordinates to confirm location to emergency services.

1c Venue - to be co	ompleted if activity is occuring at a venue.
Venue Name /	Car Park, Donnington, Newbury RG14 3AA
Venue Contact	This will be the Club Ride Organiser - published before the specific ride date on the Ride Group lists
Obtained and	N/A as this is a non-stop event. N/A N/A N/A N/A
reviewed venue:	N/A
Consideration of	N/A
previous risk ass	
Location Toilets	None
Location of	N/A Individuals should wear appropriate clothing for activity/distance and should take in
Changing Rooms	account any forecast weather conditions.
Location of nearest	t All Riders should carry a mobile phone (if they have one), so that there is always at least one person able to make a call to the
Telephone & how t	to emergency contact for a rider or to the emergency services (if required). The ride organiser should have a copy of the emergency
dial out	contact list.

1d First Aid					
Name of First Aider (if available)	attended NRC spons	ored First Aid training	b Rides, although many Ric g (and may carry First Aid k ontact the Emergency Servi	it). If there is an	999
		commended that hos	sts should use the 'What3W	ords' app to	
First Aid Kit	Available	No	Location:	N/A	

1e Person Conducting	g the Risk Assessment		
Date of risk	04-Jul-23		
Name	Newbury Road Club	Ride Organiser for event:	Tel No.
Signature			Date:



Date of initial Assessment:

- The key variables associated with the risk assessment and the way in which they will be dealt with are as follows:

 1) Start Location a new start location for an event e.g. Burford Car Park, will REQUIRE a new risk assessment to be completed. These will form the basis for Approved start locations for the club.

 2) The following will be DELEGATED to the pre-registration process, event communications and attendance registration processes (SPOND):
- All attendees MUST have pre-registered their details and In Case of Emergency contact (ICE) with SPOND so they are available to Ride Leaders/Organisers.

 - The number of attendees and their names will be available from the event registration details
 The Ride Leader will be able to identify Minors and their Guardians from the event registration details
- The destination, digital route(s) and choice of cafe stop(s) to support size / number of groups will be published in the event
 Allocation of Riders to separate sub-groups and/or start points/times (to meet prevailing e.g. COVID regulations) will be communicated prior to the ride
- 3) On the day communication to attendees prior to the departure will be via SPOND our event management App. Ride leaders will be able to advise attendees of likely risks, changes to weather, changes to route, cafe, road works etc on the day, or to advise attendees to take extra precautions (food, clothing, suncream etc).
- 4) Ride Leaders will split Large groups into subgroups of approximateley 8 or less riders before departure, each with a nominated Ride Leader 5) Any guests (non-members) will be asked to pre-register via SPOND to join a ride event, although it is accepted that some guests may occassionally turn

Name of Activity:	Cycling events starting from east of Thatcham town centre. Faster training / fitness rides often use this location in the sumonths.				
Date / Time of activity	As specified in SPOND	Start Location	Bluecoat School, Thatcham (RG18 4QN)		
Club Ride Group:	Available within Spond	Approx 25 Miles			
No Riders:	Available within Spond	Ability:	Dependent on length and pace of ride. Groups selected on expected and known abilities.	Any Minors?	Minors only allowed on rides when accompanied by parent / guardian
Club Official Managing Activity:	Club Ride Organiser / Ride Leader on the day	Tel No:	Available within Spond	Minor Name(s)	Available within Spond, together with Guardian details



Description/	This is a free car park next to the Bluecoat School. It is generally quiet in the evenings and off the main A4/Harts Hill junction, so car
location start:	should be taking approaching/leaving the car park. Cyclists should use the cycle routes in both directions east/west on the A4 to approach the traffic lights by the junction with Harts Hill lane. During the day this is used by parents doing school dropoff and
	collection, and so this location would not be suited for events starting around school times i.e. 9am or 3-4pm.
	The car park has a height restriction, which would be a hazard to vehicles with roof mounted cycles
	The car park could support social distancing in future (if required)
	There may be more than one Ride Group. Participants will be asked to pre-register their intent to join a the ride via SPOND, and each
	Ride Group will be split into sub-groups of the recommended group size (generally 8 or less).
Approximate	Proposed route distances will be published as part of pre-registration ride details in Spond.
length	
Approximate Height	Elevation gained will be be higher than a normal road cycle as this does take in climbs up and over the Ridgeway. Typically this is
Gained	greater than 1% of distance.
Other potential	Club Riders should take extra care when approaching pedestrians, horses, tractors, other slow moving vehicles, cars etc.
users of route:	
Consideration of	This is an off-road event, although it does take in some short sections of road. The Ridgeway is a popular destination for many peop
previous risk ass	including horse riders and walkers with dogs. Dogs are sometimes off leads and greater care should be exercised due to their
Emergency	This could be to the specified emergency contact and/or emergency services. The club recommends use of What3Words and/or GPS
Communication	coordinates to confirm location to emergency services.

1c Venue - to be con	npleted if activity is occuring at a venue.
Venue Name /	Car Park, Bluecoat School, Thatcham (RG18 4QN)
Venue Contact	This will be the Club Ride Organiser - published before the specific ride date on the Ride Group lists
Obtained and	N/A as this is a non-stop event. N/A N/A N/A
reviewed venue:	N/A
Consideration of	N/A
previous risk ass	
Location Toilets	None
Location of	N/A Individuals should wear appropriate clothing for activity/distance and should take into
Changing Rooms	account any forecast weather conditions.
Location of nearest	All Riders should carry a mobile phone (if they have one), so that there is always at least one person able to make a call to the
Telephone & how to	emergency contact for a rider or to the emergency services (if required). The ride organiser should have a copy of the emergency
dial out	contact list.

1d First Aid								
Name of First Aider	There will be no forr	nal first aiders on Clu	b Rides, although many F	Ride Leaders have Tel No.	999			
(if available)	attended NRC spons	attended NRC sponsored First Aid training (and may carry First Aid kit). If there is an						
	incident a member of	incident a member of the group should contact the Emergency Services (as						
	appropriate). It is recommended that hosts should use the 'What3Words' app to							
	identify their location should an incident occur							
First Aid Kit	Available	No	Location:	N/A				

1e Person Conductin	1e Person Conducting the Risk Assessment						
Date of risk	04-Jul-23						
Name	Newbury Road Club	Ride Organiser for event:	Tel No.				
Signature			Date:				

- The key variables associated with the risk assessment and the way in which they will be dealt with are as follows:

 1) Start Location a new start location for an event e.g. Burford Car Park, will REQUIRE a new risk assessment to be completed. These will form the basis for Approved start locations for the club.
- 2) The following will be DELEGATED to the pre-registration process, event communications and attendance registration processes (SPOND):
- All attendees MUST have pre-registered their details and In Case of Emergency contact (ICE) with SPOND so they are available to Ride Leaders/Organisers.
 - The number of attendees and their names will be available from the event registration details
 - The Ride Leader will be able to identify Minors and their Guardians from the event registration details
- The destination, digital route(s) and choice of cafe stop(s) to support size / number of groups will be published in the event
 Allocation of Riders to separate sub-groups and/or start points/times (to meet prevailing e.g. COVID regulations) will be communicated prior to the ride departing
- 3) On the day communication to attendees prior to the departure will be via SPOND our event management App. Ride leaders will be able to advise attendees of likely risks, changes to weather, changes to route, cafe, road works etc on the day, or to advise attendees to take extra precautions (food, clothing, suncream etc).
- 4) Ride Leaders will split Large groups into subgroups of approximateley 8 or less riders before departure, each with a nominated Ride Leader 5) Any guests (non-members) will be asked to pre-register via SPOND to join a ride event, although it is accepted that some guests may occassionally turn

Name of Activity:	Off- road cycle start location with good access to The Ridgeway.					
Date / Time of activity	As specified in SPOND	Start Location	Bury Lane Car Park, West Ilsley (Ridgeway)			
Club Ride Group:	Available within Spond	Approx 25 Miles				
No Riders:	Available within Spond	Ability:	Dependent on length and pace of ride. Groups selected on expected and known abilities.	Any Minors?	Minors only allowed on rides when accompanied by parent / guardian	
Club Official Managing Activity:	Club Ride Organiser / Ride Leader on the day	Tel No:	Available within Spond	Minor Name(s)	Available within Spond, together with Guardian details	



Description/	Bury Lane Car Park, West Ilsley: This is a free car park either side of the road at the Ridgeway.
location start:	
	Approved start points are marked in the car park: Depending on numbers the start points are labelled A and B in the picture for the
	car park. The car park is large enough to maintain social distancing for many groups of six.
	There may be more than one Ride Group. Participants will be asked to pre-register their intent to join a the ride via SPOND, and each
	Ride Group will be split into sub-groups of the recommended group size (generally 8 or less).
Approximate	Proposed route distances will be published as part of pre-registration ride details in Spond.
length	
Approximate Height	Elevation gained will be be higher than a normal road cycle as this does take in climbs up and over the Ridgeway. Typically this is
Gained	greater than 1% of distance.
Other potential	Club Riders should take extra care when approaching pedestrians, horses, tractors, other slow moving vehicles, cars etc.
users of route:	
Consideration of	This is an off-road event, although it does take in some short sections of road. The Ridgeway is a popular destination for many people
previous risk ass	including horse riders and walkers with dogs. Dogs are sometimes off leads and greater care should be exercised due to their
Emergency	This could be to the specified emergency contact and/or emergency services. The club recommends use of What3Words and/or GPS
Communication	coordinates to confirm location to emergency services.

1c Venue - to be com	pleted if activity is occuring at a venue.
Venue Name /	Bury Lane Car Park, West Ilsley (Ridgeway)
Venue Contact	This will be the Club Ride Organiser - published before the specific ride date on the Ride Group lists
Obtained and	N/A as this is a non-stop event. N/A N/A N/A
reviewed venue:	N/A
Consideration of	N/A
previous risk ass	
Location Toilets	None
Location of	N/A Individuals should wear appropriate clothing for activity/distance and should take into
Changing Rooms	account any forecast weather conditions.
Location of nearest	All Riders should carry a mobile phone (if they have one), so that there is always at least one person able to make a call to the
Telephone & how to	emergency contact for a rider or to the emergency services (if required). The ride organiser should have a copy of the emergency
dial out	contact list.

1d First Aid								
Name of First Aider	There will be no forn	There will be no formal first aiders on Club Rides, although many Ride Leaders have Tel No. 999						
(if available)	attended NRC sponsored First Aid training (and may carry First Aid kit). If there is an							
	incident a member of the group should contact the Emergency Services (as							
	appropriate). It is recommended that hosts should use the 'What3Words' app to							
	identify their location should an incident occur							
First Aid Kit	Available	No	Location:	N/A				

Le Person Conducting the Risk Assessment							
Date of risk	04-May-23	1					
Name	Newbury Road Club	Ride Organiser for event:	Tel No.				
Signature			Date:				

Risk Assessment - Stratford Park Car Park,

Date of initial Assessment:

- The key variables associated with the risk assessment and the way in which they will be dealt with are as follows:

 1) Start Location a new start location for an event e.g. Burford Car Park, will REQUIRE a new risk assessment to be completed. These will form the basis for Approved start locations for the club.
- 2) The following will be DELEGATED to the pre-registration process, event communications and attendance registration processes (SPOND):

 All attendees MUST have pre-registered their details and In Case of Emergency contact (ICE) with SPOND so they are available to Ride Leaders/Organisers.
- acers/urganisers.

 The number of attendees and their names will be available from the event registration details

 The Ride Leader will be able to identify Minors and their Guardians from the event registration details

 The destination, digital route(s) and choice of cafe stop(s) to support size / number of groups will be published in the event

 Allocation of Riders to separate sub-groups and/or start points/times (to meet prevailing e.g. COVID regulations) will be communicated prior to the
 leadersting ride departing
- 3) On the day communication to attendees prior to the departure will be via SPOND our event management App. Ride leaders will be able to advise attendees of likely risks, changes to weather, changes to route, cafe, road works etc on the day, or to advise attendees to take extra precautions (food, clothing, suncream etc).
- 4) Ride Leaders will split Large groups into subgroups of approximateley 8 or less riders before departure, each with a nominated Ride Leader 5) Any guests (non-members) will be asked to pre-register via SPOND to join a ride event, although it is accepted that some guests may occassionally turn

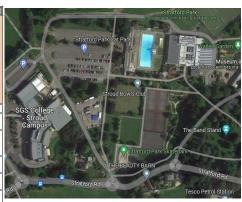
1a Club Official and	Riders						
Name of	Weekend Club Rides from East Meon for the South Downs. The Ride will be a circular route following tarmacked roads out to a						
Activity:	destination / café stop and then returning to East Meon.						
Date / Time of activity	As specified in SPOND	Start Location	Stratford Park Car Park, Stroud GL5 4AH				
Club Ride Group:	Available within Spond						
No Riders:	Available within Spond	Ability:	Dependent on length and pace of ride. Groups selected on expected and known abilities.	Any Minors?	Minors only allowed on rides when accompanied by parent / guardian		
Club Official Managing Activity:	Club Ride Organiser / Ride Leader on the day	Tel No:	Available within Spond	Minor Name(s)	Available within Spond, together with Guardian details		

Description/ location start:	Stratford Park Car Park, Stroud GL5 4AH: This is a free car park that serves the Park, Museum and Leisure Centre. It is free to park. The car park is large enough to maintain social distancing of groups if required. Depending on the event there may be more than one Ride Group. Participants will be asked to pre-register their intent to join a
	specific ride Group via SPOND, and each Ride Group will be split into sub-groups of the recommended group size (generally 8 or less). Based on total numbers for a destination, a cafe will be chosen that is large enough for the group, or if necessary more than one cafe will be chosen.
Approximate length	Proposed route distances will be published as part of pre-registration ride details
Approximate Height Gained	Elevation gained will be typically 1% of ride distance, which for a 30k ride is c300m, 70k ride is c700m and 100k is c1000m
Other potential users of route:	Club Riders should take extra care when approaching pedestrians, horses, tractors, other slow moving vehicles, cars etc.
Consideration of previous risk ass	N/A
Emergency Communication	This could be to the specified emergency contact and/or emergency services. The club recommends use of What3Words and/or GPS coordinates to confirm location to emergency services.

Communication	coordinates to commin location to emergency services.						
1c Venue - to be com	npleted if activity is occuring at a venue.						
Venue Name /	Stratford Park Car Park, Stroud						
Venue Contact	This will be the Club Ride Organiser - published before the specific ride date on the Ride Group lists						
Obtained and	1. Health and Safety Policy N/A 2. Normal Op Procedures N/A						
reviewed venue:	3. Emergency Op Procedures N/A						
Consideration of	N/A						
previous risk ass							
Location Toilets	None						
Location of	N/A Individuals should wear appropriate clothing for activity/distance and should take into						
Changing Rooms	account any forecast weather conditions.						
Location of nearest	All Riders should carry a mobile phone (if they have one), so that there is always at least one person able to make a call to the						
Telephone & how to	emergency contact for a rider or to the emergency services (if required). The ride organiser should have a copy of the emergency						
dial out	contact list.						

1d First Aid						
Name of First Aider	There will be no fo	rmal first aiders on Clu	b Rides, although mar	y Ride Leaders have Tel No.	999	
(if available)	attended NRC spor	sored First Aid training	(and may carry a firs	t aid kit). If there is an		
incident a member of the group should contact the Emergency Services (as						
	appropriate).					
First Aid Kit	Available	Y/N	Location:	N/A		

1e Person Conductin	1e Person Conducting the Risk Assessment						
Date of risk	27-Apr-21						
Name	Newbury Road Club	Ride Organiser for event	Tel No.				
Signature			Date:				



- 1) Start Location a new start location for an event e.g. Burford Car Park, will REQUIRE a new risk assessment to be completed. These will form the basis for Approved start locations for the club.
- 2) The following will be DELEGATED to the pre-registration process, event communications and attendance registration processes (SPOND):

 All attendees MUST have pre-registered their details and In Case of Emergency contact (ICE) with SPOND so they are available to Ride
- Leaders/Organisers.
 The number of attendees and their names will be available from the event registration details
 - The Ride Leader will be able to identify Minors and their Guardians from the event registration details
 - The destination, digital route(s) and choice of cafe stop(s) to support size / number of groups will be published in the event
- Allocation of Riders to separate sub-groups and/or start points/times (to meet prevailing e.g. COVID regulations) will be communicated prior to the ride departing
- 3) On the day communication to attendees prior to the departure will be via SPOND our event management App. Ride leaders will be able to advise attendees of likely risks, changes to weather, changes to route, cafe, road works etc on the day, or to advise attendees to take extra precautions (food, clothing, suncream etc).
- 4) Ride Leaders will split Large groups into subgroups of approximateley 8 or less riders before departure, each with a nominated Ride Leader
- 5) Any guests (non-members) will be asked to pre-register via SPOND to join a ride event, although it is accepted that some guests may occassionally turn up

1a Club Official and Riders								
Name of	Weekend Club Rides from East Meon for the South Downs. The Ride will be a circular route following tarmacked roads out to a							
Activity:	destination / café stop and then returning to East Meon.							
Date / Time	Sunday Morning as specified in	Start	Village Car Park, East Meon, GU32 1PF					
of activity	SPOND	Location						
Club Ride Group:	Available within Spond							
No Riders:	Available within Spond	Ability:	Dependent on length and pace of ride.	Any	Minors only allowed on rides			
			Groups selected on expected and known	Minors?	when accompanied by parent /			
			abilities.		guardian			
Club Official	Club Ride Organiser / Ride	Tel No:	Available within Spond	Minor	Available within Spond, together			
Managing Activity:	Leader on the day			Name(s)	with Guardian details			

Description/ location start:	Village Car Park, East Meon, GU32 1PF: This is a very quiet location on the edge of the village.
	Approved start points are marked in the car park: labelled start points A and B in the picture for the park. The car park is free and can be busy with walkers, allotment holders and village hall attendance. The car park has a height barrier and drivers must be aware of the height restriction. The car park is large enough to maintain social distancing for two groups of six.
	Depending on the event there may be more than one Ride Group. Participants will be asked to pre-register their intent to join a specific ride Group via SPOND, and each Ride Group will be split into sub-groups of the recommended group size (generally 8 or less). Based on total numbers for a destination, a cafe will be chosen that is large enough for the group, or if necessary more than one cafe will be chosen.
Approximate length	Proposed route distances will be published as part of pre-registration ride details
Approximate Height Gained	Elevation gained will be typically 1% of ride distance, which for a 30k ride is c300m, 70k ride is c700m and 100k is c1000m
Other potential users of route:	Club Riders should take extra care when approaching pedestrians, horses, tractors, other slow moving vehicles, cars etc.
Consideration of	N/A
previous risk ass	
Emergency	This could be to the specified emergency contact and/or emergency services. The club recommends use of What3Words and/or GPS
Communication	coordinates to confirm location to emergency services.

1c Venue - to be com	pleted if activity is occuring at a venue.
Venue Name /	Village Car Park, East Meon
Venue Contact	This will be the Club Ride Organiser - published before the specific ride date on the Ride Group lists
Obtained and	1. Health and Safety Policy N/A 2. Normal Op Procedures N/A
reviewed venue:	3. Emergency Op Procedures N/A
Consideration of	N/A
previous risk ass	
Location Toilets	None
Location of Changing	N/A Individuals should wear appropriate clothing for activity/distance and should take into
Rooms	account any forecast weather conditions.
Location of nearest	All Riders should carry a mobile phone (if they have one), so that there is always at least one person able to make a call to the
Telephone & how to	emergency contact for a rider or to the emergency services (if required). The ride organiser should have a copy of the emergency
dial out	contact list.

1d First Aid								
	There will be no form				999			
(if available)	attended NRC sponse	attended NRC sponsored First Aid training (and may carry a first aid kit). If there is an						
	incident a member of the group should contact the Emergency Services (as							
	annronriate)							
First Aid Kit	Available	No	Location:	N/A				

1e Person Conducting the Risk Assessment						
Date of risk	12-Apr-21	Į.				
Name	Newbury Road Club	Ride Organiser for event	Tel No.			
Signature			Date:			



Date of initial Assessment:

- The key variables associated with the risk assessment and the way in which they will be dealt with are as follows:

 1) Start Location a new start location for an event e.g. Burford Car Park, will REQUIRE a new risk assessment to be completed. These will form the basis for Approved start locations for the club.

 2) The following will be DELEGATED to the pre-registration process, event communications and attendance registration processes (SPOND):
- All attendees MUST have pre-registered their details and In Case of Emergency contact (ICE) with SPOND so they are available to Ride Leaders/Organisers.

 - The number of attendees and their names will be available from the event registration details
 The Ride Leader will be able to identify Minors and their Guardians from the event registration details
- The destination, digital route(s) and choice of cafe stop(s) to support size / number of groups will be published in the event
 Allocation of Riders to separate sub-groups and/or start points/times (to meet prevailing e.g. COVID regulations) will be communicated prior to the ride departing
- 3) On the day communication to attendees prior to the departure will be via SPOND our event management App. Ride leaders will be able to advise attendees of likely risks, changes to weather, changes to route, cafe, road works etc on the day, or to advise attendees to take extra precautions (food, clothing, suncream etc).
- 4) Ride Leaders will split Large groups into subgroups of approximateley 8 or less riders before departure, each with a nominated Ride Leader 5) Any guests (non-members) will be asked to pre-register via SPOND to join a ride event, although it is accepted that some guests may occassionally turn

1a Club Official and I	1a Club Official and Riders							
Name of Activity:	Weekend Club Rides from Alresford Each Club Ride will be a circular route following tarmacked roads out to a destination / café stop and then returning to Alresford.							
Date / Time of activity	Sunday Morning as specified in SPOND	Start Location	Station Car Park (45 mile group) Post Code SO24 9JL	Start Location	Jacklyns Lane Car Park (30 mile group) Post Code SO24 9FD			
Club Ride Group:	Available within Spond							
No Riders:	Available within Spond	Ability:	Various dependent on length / pace of ride, with individuals asked to select a ride within their capabilities.	Any Minors?	Minors only allowed on rides when accompanied by parent / guardian			
Club Official Managing Activity:	Club Ride Organiser / Ride Leader on the day	Tel No:	Available within Spond	Minor Name(s)	Available within Spond, together with Guardian details			

Description/	Station Road Car Park, Alresford, SO24 9JL: This is a quiet location away from the busy town centre.
location start:	Jacklyns Lane Car Park, Alresford, SO24 9FD: This is a quite location away from the busy town centre.
	Approved start points are marked in the car park: labelled start points A and B in the pictures for both car parks. The car parks are currently free on Sundays and can be busy when the Watercress Line Railway is operating. The town is very popular with many cars and cyclists at peak times. Cyclists should be aware of traffic entering and exiting the car parks, particularly along Station Road. The car park is large enough to maintain social distancing for two groups of six in each.
	Depending on the event there may be more than one Ride Group with varying intended ride difficulty e.g. 30 mile green, 45 mile blue or 60 mile red / black. Participants will be asked to pre-register their intent to join a specific ride Group via SPOND, and each Ride Group will be split into sub-groups of the recommended group size (generally 8 or less). Based on total numbers for a destination, a
Approximate length	Proposed route distances will be published as part of pre-registration ride details
Approximate Height Gained	Elevation gained will be typically 1% of ride distance, which for a 30k ride is c300m, 70k ride is c700m and 100k is c1000m
Other potential users of route:	Club Riders should take extra care when approaching pedestrians, horses, tractors, other slow moving vehicles, cars etc.
Consideration of previous risk ass	N/A
Emergency	This could be to the specified emergency contact and/or emergency services. The club recommends use of What3Words and/or GPS
Communication	coordinates to confirm location to emergency services.

1c Venue - to be con	npleted if activity is occuring at	a venue.						
Venue Name /		Station Road and Jacklyns Road Car Parks						
Venue Contact	This will be the Club Ride Orga	niser - publ	ished before the specific ride date on the I	Ride Group lists				
Obtained and	1. Health and Safety Policy	N/A	2. Normal Op Procedures	N/A				
reviewed venue:			3. Emergency Op Procedures	N/A				
Consideration of	N/A							
previous risk ass								
Location Toilets	None							
Location of	N/A		Individuals should wear appropriate cl	lothing for activity/distance and should take into				
Changing Rooms			account any forecast weather condition	ons.				
Location of nearest	All Riders should carry a mobil	e phone (if	they have one), so that there is always at I	least one person able to make a call to the				
Telephone & how to	emergency contact for a rider	or to the er	nergency services (if required). The ride or	rganiser should have a copy of the emergency				
dial out	contact list.							

1d First Aid								
Name of First Aider	There will be no for	mal first aiders on Clu	b Rides, although many	Ride Leaders have Tel No.	999			
			g (and may carry a first a ontact the Emergency Se	•				
First Aid Kit	Available	No	Location:	N/A				

1e Person Conducting the Risk Assessment						
Date of risk	12-Apr-21					
Name	Newbury Road Club	Ride Organiser for event	Tel No.			
Signature			Date:			





Date of initial Assessment:

When completing this form you must complete sections 1a, 1d, 1e and 2a, and either section 1b or 1c prior to your first session. You must complete section 2b (by dating and initialling the relevant box) prior to every session. The entire Risk Assessment Form should be reviewed at appropriate regular intervals (eg six monthly).

- 1) Start Location a new start location for an event e.g. Burford Car Park, will REQUIRE a new risk assessment to be completed. These will form the basis for Approved start locations for the club.
- 2) The following will be DELEGATED to the pre-registration process, event communications and attendance registration processes (SPOND):

 All attendees MUST have pre-registered their details and In Case of Emergency contact (ICE) with SPOND so they are available to Ride
- Leaders/Organisers.
 - The number of attendees and their names will be available from the event registration details

 - The Ride Leader will be able to identify Minors and their Guardians from the event registration details The destination, digital route(s) and choice of cafe stop(s) to support size / number of groups will be published in the event
- Allocation of Riders to separate sub-groups and/or start points/times (to meet prevailing e.g. COVID regulations) will be communicated prior to the ride departing
- 3) On the day communication to attendees prior to the departure will be via SPOND our event management App. Ride leaders will be able to advise attendees of likely risks, changes to weather, changes to route, cafe, road works etc on the day, or to advise attendees to take extra precautions (food, clothing, suncream etc).
- 4) Ride Leaders will split Large groups into subgroups of approximateley 8 or less riders before departure, each with a nominated Ride Leader 5) Any guests (non-members) will be asked to pre-register via SPOND to join a ride event, although it is accepted that some guests may occassionally turn

1a Club Official and I	Riders							
Name of Activity:	Mid-week & Weekend Club Rides from Acland Hall Each Club Ride will be a circular route following tarmacked roads out to a destination / café stop and then returning to ColdAsh.							
Date / Time of activity	Sunday Mornings as specified in SPOND	Start Location	Acland Hall, ColdAsh	Start Location				
Club Ride Group:	Available within Spond							
No Riders:	Available within Spond	Ability:	Various dependent on length / pace of ride, with individuals asked to select a ride within their capabilities.	Any Minors?	Minors only allowed on rides when accompanied by parent / guardian			
Club Official Managing Activity:	Club Ride Organiser / Ride Leader on the day	Tel No:	Available within Spond	Minor Name(s)	Available within Spond, together with Guardian details			

Description/ location start:	Acland Hall car park, Hermitage Rd, Cold Ash, Thatcham RG18 9JH: This is a quiet location away from the busy town centre. Approved start points are marked in the car park: labelled start points A, B and C in the picture. This is near the exit of a car park, so riders must take care and be aware of cars coming and going. However, the locations are on paved areas and provide sufficient space for social distancing.
	Depending on the event there may be more than one Ride Group with varying intended ride difficulty e.g. 30 mile green, 45 mile blue or 60 mile red / black. Participants will be asked to pre-register their intent to join a specific ride Group via SPOND, and each Ride Group will be split into sub-groups of the recommended group size (generally 8 or less). Based on total numbers for a destination, a cafe will be chosen that is large enough for the group, or if necessary more than one cafe will be chosen.
Approximate length	Proposed route distances will be published as part of pre-registration ride details
Approximate Height Gained	Elevation gained will be typically 1% of ride distance, which for a 30k ride is c300m, 70k ride is c700m and 100k is c1000m
Other potential users of route:	Club Riders should take extra care when approaching pedestrians, horses, tractors, other slow moving vehicles, cars etc.
Consideration of previous risk ass	N/A
Emergency Communication	This could be to the specified emergency contact and/or emergency services. The club recommends use of What3Words and/or GPS coordinates to confirm location to emergency services.

1c Venue - to be com	pleted if activity is occuring at a venue.			
Venue Name /	Acland Memorial Hall Car Park			
Venue Contact	This will be the Club Ride Organiser - published before the specific ride date on the Ride Group lists			
Obtained and	1. Health and Safety Policy N/A 2. Normal Op Procedures N/A			
reviewed venue:	3. Emergency Op Procedures N/A			
Consideration of	N/A			
previous risk ass				
Location Toilets	None (unless Hall is being hired)			
Location of Changing	N/A Individuals should wear appropriate clothing for activity/distance and should take into			
Rooms	account any forecast weather conditions.			
Location of nearest	All Riders should carry a mobile phone (if they have one), so that there is always at least one person able to make a call to the			
Telephone & how to	emergency contact for a rider or to the emergency services (if required). The ride organiser should have a copy of the emergency			
dial out	contact list.			

1d First Aid					
Name of First Aider	There will be no fo	ormal first aiders on Clu	ub Rides, although ma	ny Ride Leaders have Tel No.	
(if available)	attended NRC spo	attended NRC sponsored First Aid training (and may carry a first aid kit). If there is an			
	incident a membe	incident a member of the group should contact the Emergency Services (as			
	appropriate).				
First Aid Kit	Available	No	Location:	N/A	

le Person Conducting the Risk Assessment				
Date of risk	30-Aug-20			
Name	Newbury Road Club	Ride Organiser for event	Tel No.	
Signature			Date:	



- 1) Start Location a new start location for an event e.g. Burford Car Park, will REQUIRE a new risk assessment to be completed. These will form the basis for Approved start locations for the club.
- 2) The following will be DELEGATED to the pre-registration process, event communications and attendance registration processes (SPOND):

 All attendees MUST have pre-registered their details and In Case of Emergency contact (ICE) with SPOND so they are available to Ride
- Leaders/Organisers.
 - The number of attendees and their names will be available from the event registration details

 - The Ride Leader will be able to identify Minors and their Guardians from the event registration details The destination, digital route(s) and choice of cafe stop(s) to support size / number of groups will be published in the event
- Allocation of Riders to separate sub-groups and/or start points/times (to meet prevailing e.g. COVID regulations) will be communicated prior to the
- 3) On the day communication to attendees prior to the departure will be via SPOND our event management App. Ride leaders will be able to advise attendees of likely risks, changes to weather, changes to route, cafe, road works etc on the day, or to advise attendees to take extra precautions (food, clothing, suncream etc).
- 4) Ride Leaders will split Large groups into subgroups of approximateley 8 or less riders before departure, each with a nominated Ride Leader
- 5) Any guests (non-members) will be asked to pre-register via SPOND to join a ride event, although it is accepted that some guests may occassionally turn

1a Club Official and I	la Club Official and Riders				
Name of Activity:	Weekend 'special' rides from Newbury requiring participants to be dropped off / picked up (with adequate parking for out of hours)				
Date / Time of activity	Meet point for away rides	Start Location	Retail Park, Newbury, RG14 7HU	Start Location	
Club Ride Group:	Available within Spond				
No Riders:	Available within Spond	Ability:	Various dependent on length / pace of ride, with individuals asked to select a ride within their capabilities.	Any Minors?	Minors only allowed on rides when accompanied by parent / guardian
Club Official Managing Activity:	Club Ride Organiser / Ride Leader on the day	Tel No:	Available within Spond	Minor Name(s)	Available within Spond, together with Guardian details

1b Route	
Description/	Pizzahut car park, Newbury Retail Park, Pinchington Ln, Newbury RG14 7HU: This is a quiet location suitable for weekend out of
location start:	hours as a start point requiring dropoff/pickup. NOT recommended for weekday rides. Approved start points are in the car park,
	labelled points A and B in the picture. This is near the exit of the car park, so riders must take care and be aware of cars coming and
	going. However, the locations are on paved areas and provide sufficient space for social distancing.
	Depending on the event there may be more than one Ride Group with varying intended ride difficulty e.g. 30 mile green, 45 mile
	blue or 60 mile red / black. Participants will be asked to pre-register their intent to join a specific ride Group via SPOND, and each
	Ride Group will be split into sub-groups of the recommended group size (generally 8 or less). Based on total numbers for a
	destination, a cafe will be chosen that is large enough for the group, or if necessary more than one cafe will be chosen.
Approximate length	Proposed route distances will be published as part of pre-registration ride details
Approximate Height	Elevation gained will be typically 1% of ride distance, which for a 30k ride is c300m, 70k ride is c700m and 100k is c1000m
Gained	
Other potential	Club Riders should take extra care when approaching pedestrians, horses, tractors, other slow moving vehicles, cars etc.
users of route:	
Consideration of	N/A
previous risk ass	
Emergency	This could be to the specified emergency contact and/or emergency services. The club recommends use of What3Words and/or
Communication	GPS coordinates to confirm location to emergency services.

1c Venue - to be com	pleted if activity is occuring at a venue.
Venue Name /	Retail Park
Venue Contact	This will be the Club Ride Organiser - published before the specific ride date on the Ride Group lists
Obtained and	1. Health and Safety Policy N/A 2. Normal Op Procedures N/A
reviewed venue:	3. Emergency Op Procedures N/A
Consideration of	N/A
previous risk ass	
Location Toilets	N/A
Location of Changing	N/A Individuals should wear appropriate clothing for activity/distance and should take into
Rooms	account any forecast weather conditions.
Location of nearest	All Riders should carry a mobile phone (if they have one), so that there is always at least one person able to make a call to the
Telephone & how to	emergency contact for a rider or to the emergency services (if required). The ride organiser should have a copy of the emergency
dial out	contact list.

1d First Aid					
(if available)	attended NRC spon		g (and may carry a fi	iny Ride Leaders have Tel No. st aid kit). If there is an y Services (as	
First Aid Kit	Available	No	Location:	N/A	

1e Person Conducting the Risk Assessment					
Date of risk	31-Jul-20				
Name	Newbury Road Club	Ride Organiser for event	Tel No.		
Signature			Date:		



- The key variables associated with the risk assessment and the way in which they will be dealt with are as follows:

 1) Start Location a new start location for an event e.g. Burford Car Park, will REQUIRE a new risk assessment to be completed. These will form the basis 2) The following will be DELEGATED to the pre-registration process, event communications and attendance registration processes (SPOND):

 - All attendees MUST have pre-registered their details and In Case of Emergency contact (ICE) with SPOND so they are available to Ride
- Leaders/Organisers.

 The number of attendees and their names will be available from the event registration details
- The Ride Leader will be able to identify Minors and their Guardians from the event registration details

 The destination, digital route(s) and choice of cafe stop(s) to support size / number of groups will be published in the event
- Allocation of Riders to separate sub-groups and/or start points/times (to meet prevailing e.g. COVID regulations) will be communicated prior to the ride departing
 3) On the day communication to attendees prior to the departure will be via SPOND our event management App. Ride leaders will be able to advise
- attendees of likely risks, changes to weather, changes to route, cafe, road works etc on the day, or to advise attendees to take extra precautions (food,
- 4) Ride Leaders will split Large groups into subgroups of approximateley 8 or less riders before departure, each with a nominated Ride Leader
- 5) Any guests (non-members) will be asked to pre-register via SPOND to join a ride even, although it is accepted that some guests may occassionally

1a Club Official and	1a Club Official and Riders				
Name of	special' rides in the Cotswolds departing from Burford				
Activity:	Each Club Ride will be a circular route following tarmacked roads out to a destination / café stop and then returning to Burford.				
Date / Time	Available within Spond	Start		Start	Burford Car Park OX18 4DN
of activity		Location		Location	
Club Ride Group:	Available within Spond				
No Riders:	Available within Spond	Ability:	Various dependent on length / pace of ride, with individuals asked to select a ride within their capabilities.	Any Minors?	Minors only allowed on rides when accompanied by parent / guardian
Club Official Managing Activity:	Club Ride Organiser / Ride Leader on the day	Tel No:	Available within Spond	Minor Name(s)	Available within Spond, together with Guardian details

1b Route	
Description/ location start:	Main carpark (free) in Burford centre, location Burford OX18 4DN: This is a quiet location, with plenty of space, especially suitable for an early departure or a midweek start as the car park tends to be quiet. Approved start points are in the car park, labelled points A, B and C in the picture. This is away from the entry/exit of the car park, but riders must take care and be aware of cars coming and going. However, the locations are open areas and provide sufficient space for social distancing. Entrance to the car park is via a single track, two-way road bridge with sidewalk. Drivers and cyclists are advised to be extra
	cautious whilst approaching and crossing the bridge as this is also a pedestrian crossing. Depending on the event there may be more than one Ride Group with varying intended ride difficulty e.g. 30 mile green, 45 mile blue or 60 mile red / black. Participants will be asked to pre-register their intent to join a specific ride Group via SPOND, and each Ride Group will be split into sub-groups of the recommended group size (generally 8 or less). Based on total numbers for a destination, a cafe will be chosen that is large enough for the group, or if necessary more than one cafe will be chosen.
Approximate length	Proposed route distances will be published as part of pre-registration ride details
Approximate Height Gained	Elevation gained will be typically 1% of ride distance, which for a 30k ride is c300m, 70k ride is c700m and 100k is c1000m
Other potential users of route:	Club Riders should take extra care when approaching pedestrians, horses, tractors, other slow moving vehicles, cars etc.
Consideration of previous risk ass	N/A
Emergency Communication	This could be to the specified emergency contact and/or emergency services. The club recommends use of What3Words and/or GPS coordinates to confirm location to emergency services.

1c Venue - to be con	npleted if activity is occuring at a venue.
Venue Name /	NA NA
Venue Contact	This will be the Club Ride Organiser - published before the specific ride date on the Ride Group lists
Obtained and	Health and Safety Policy N/A 2. Normal Op Procedures N/A
reviewed venue:	3. Emergency Op Procedures N/A
Consideration of	N/A
previous risk ass	
Location Toilets	Nearest Public Toilets are within the Car Park
Location of	N/A Individuals should wear appropriate clothing for activity/distance and should take into
Changing Rooms	account any forecast weather conditions.
Location of nearest	All Riders should carry a mobile phone (if they have one), so that there is always at least one person able to make a call to the
Telephone & how to	emergency contact for a rider or to the emergency services (if required). The ride organiser should have a copy of the emergency
dial out	contact list.

1d First Aid							
Name of First Aider	There will be no for	here will be no formal first aiders on Club Rides, although many Ride Leaders have Tel No.					
	attended NRC spons an incident a memb appropriate).			rst aid kit). If there is ency Services (as			
First Aid Kit	Available	No	Location:	N/A			

1e Person Conducting the Risk Assessment					
Date of risk	01-Mar-21				
Name	Newbury Road Club	Ride Organiser for event	Tel No.		
Signature			Date:		



- 1) Start Location a new start location for an event e.g. Burford Car Park, will REQUIRE a new risk assessment to be completed. These will form the basis for Approved start locations for the club.
- 2) The following will be DELEGATED to the pre-registration process, event communications and attendance registration processes (SPOND):

 All attendees MUST have pre-registered their details and In Case of Emergency contact (ICE) with SPOND so they are available to Ride
- Leaders/Organisers.
 - The number of attendees and their names will be available from the event registration details

 - The Ride Leader will be able to identify Minors and their Guardians from the event registration details The destination, digital route(s) and choice of cafe stop(s) to support size / number of groups will be published in the event
- Allocation of Riders to separate sub-groups and/or start points/times (to meet prevailing e.g. COVID regulations) will be communicated prior to the ride departing
- 3) On the day communication to attendees prior to the departure will be via SPOND our event management App. Ride leaders will be able to advise attendees of likely risks, changes to weather, changes to route, cafe, road works etc on the day, or to advise attendees to take extra precautions (food, clothing, suncream etc).
- 4) Ride Leaders will split Large groups into subgroups of approximateley 8 or less riders before departure, each with a nominated Ride Leader 5) Any guests (non-members) will be asked to pre-register via SPOND to join a ride event, although it is accepted that some guests may occassionally turn

1a Club Official and	Riders					
Name of Activity:	Special rides departing / returning from ferry terminal to IoW. The car park has been chosen due to ease of booking and proximity to ferry terminal. Access to the Ferry Terminal is along a cycle path along the side of West Quay Road. Care must be taken at the roundabout aproaching the Ferry Terminal, as this can get busy with cars entering/exiting the terminus.					
Date / Time of activity	Available within Spond	Start Location	Leisure World (Odeon) Car Park, West Quay Road, SO15 1RE	Start Location		
Club Ride Group:	Available within Spond					
No Riders:	Available within Spond	Ability:	Various dependent on length / pace of ride, with individuals asked to select a ride within their capabilities.	Any Minors?	Minors only allowed on rides when accompanied by parent / guardian	
Club Official Managing Activity:	Club Ride Organiser / Ride Leader on the day	Tel No:	Available within Spond	Minor Name(s)	Available within Spond, together with Guardian details	

1b Route	
Description/	Main carpark (pay as you go via mobile) at Leisure World (Odeon) off West Quay Road, approximately 500m from Ferry Terminal.
location start:	Approved start points are in the car park, labelled points A, B and C in the picture. This is away from the entry/exit of the car park, but riders must take care and be aware of cars coming and going. However, the locations are open areas and provide sufficient space for social distancing.
	West Quay Road is a busy dual carriageway, and ride participants should follow the cycle path and access road that runs parallel (south) of the carriageway. Especial care should be taken at the roundabout into Town Quay. Cyclists must stop and cross Herbert Walker Avenue and then enter the ferry port (which can be busy when vehicles are preparing to board or leaving the ferry terminal).
	There is good access to/from the Car Ferry Port in Cowes. but care should be taken in the built up areas cycling up the hill and out of Cowes. Otherwise the IoW cycle route is cycle friendly and quiet, with good tarmac, avoiding the major towns.
	Depending on the event there may be more than one Ride Group with varying intended ride difficulty e.g. 30mile green, 45 mile blue or 60 mile red / black. Participants will be asked to pre-register their intent to join a specific ride Group via SPOND, and each
Approximate length	Proposed route distances will be published as part of pre-registration ride details (available on Spond)
Approximate Height Gained	Elevation gained will be typically 1% of ride distance, which for a 30k ride is c300m, 70k ride is c700m and 100k is c1000m
Other potential	Club Riders should take extra care when approaching pedestrians, horses, tractors, other slow moving vehicles, cars etc.
users of route:	
Consideration of	N/A
previous risk ass	
Emergency	This could be to the specified emergency contact and/or emergency services. The club recommends use of What3Words and/or
Communication	GPS coordinates to confirm location to emergency services.

1c Venue - to be com	pleted if activity is occuring at a venue.
Venue Name /	NA .
Venue Contact	This will be the Club Ride Organiser - published before the specific ride date on the Ride Group lists
Obtained and	1. Health and Safety Policy N/A 2. Normal Op Procedures N/A
reviewed venue:	3. Emergency Op Procedures N/A
Consideration of	N/A
previous risk ass	
Location Toilets	Nearest Public Toilets are within the Car Park
Location of Changing	N/A Individuals should wear appropriate clothing for activity/distance and should take into
Rooms	account any forecast weather conditions.
Location of nearest	All Riders should carry a mobile phone (if they have one), so that there is always at least one person able to make a call to the
Telephone & how to	emergency contact for a rider or to the emergency services (if required). The ride organiser should have a copy of the emergency
dial out	contact list.

1d First Aid					
Name of First Aider	There will be no form	nal first aiders on Clu	b Rides, although n	nany Ride Leaders have Tel No.	
, ,	attended NRC spons incident a member of appropriate).	•		irst aid kit). If there is an cy Services (as	
First Aid Kit	Available	No	Location:	N/A	

1e Person Conductir	ng the Risk Assessment			
Date of risk	01-Mar-21	Į.		
Name	Newbury Road Club	Ride Organiser for event	Tel No.	
Signature			Date:	



- 1) Start Location a new start location for an event e.g. Burford Car Park, will REQUIRE a new risk assessment to be completed. These will form the basis for Approved start locations for the club.
- 2) The following will be DELEGATED to the pre-registration process, event communications and attendance registration processes (SPOND):

 All attendees MUST have pre-registered their details and In Case of Emergency contact (ICE) with SPOND so they are available to Ride Leaders/Organisers.
 - The number of attendees and their names will be available from the event registration details

 - The Ride Leader will be able to identify Minors and their Guardians from the event registration details The destination, digital route(s) and choice of cafe stop(s) to support size / number of groups will be published in the event
- Allocation of Riders to separate sub-groups and/or start points/times (to meet prevailing e.g. COVID regulations) will be communicated prior to the ride departing
- 3) On the day communication to attendees prior to the departure will be via SPOND our event management App. Ride leaders will be able to advise attendees of likely risks, changes to weather, changes to route, cafe, road works etc on the day, or to advise attendees to take extra precautions (food, clothing, suncream etc).
- 4) Ride Leaders will split Large groups into subgroups of approximateley 8 or less riders before departure, each with a nominated Ride Leader 5) Any guests (non-members) will be asked to pre-register via SPOND to join a ride event, although it is accepted that some guests may occassionally turn and the state of the

1a Club Official and	ta Club Official and Riders							
Name of Activity:	Start point for special rides south of Newbury down into The Test Valley Each Club Ride will be a circular route following tarmacked roads out to a destination / café stop and then returning to Newbury.							
Date / Time of activity	Available within Spond	Start Location		Start Location	Burford Car Park OX18 4DN			
Club Ride Group:	Available within Spond							
No Riders:	Available within Spond	Ability:	Various dependent on length / pace of ride, with individuals asked to select a ride within their capabilities.	Any Minors?	Minors only allowed on rides when accompanied by parent / guardian			
Club Official Managing Activity:	Club Ride Organiser / Ride Leader on the day	Tel No:	Available within Spond	Minor Name(s)	Available within Spond, together with Guardian details			

1b Route	
Description/ location start:	The carpark in front of Burghclere Sports and Social lub is free to use and has plenty of space. As there may be more than one Ride Group with varying intended ride difficulty e.g. 30 mile green, 45 mile blue or 60 mile red / black departing the car park, participants will be asked to pre-register their intent to join a specific ride Group via SPOND, and each Ride Group will be split into sub-groups of the recommended group size (generally 8 or less). Based on total numbers for a destination, cafe(s) will be chosen that are large enough for the group(s).
Approximate length	Proposed route distances will be published as part of pre-registration ride details
Approximate Height Gained	Elevation gained will be typically 1% of ride distance, which for a 30k ride is c300m, 70k ride is c700m and 100k is c1000m
Other potential users of route:	Club Riders should take extra care when approaching pedestrians, horses, tractors, other slow moving vehicles, cars etc.
Consideration of previous risk ass	N/A
Emergency Communication	This could be to the specified emergency contact and/or emergency services. The club recommends use of What3Words and/or GPS coordinates to confirm location to emergency services.

1c Venue - to be com	pleted if activity is occuring at a venue.
Venue Name /	NA .
Venue Contact	This will be the Club Ride Organiser - published before the specific ride date on the Ride Group lists
Obtained and	1. Health and Safety Policy N/A 2. Normal Op Procedures N/A
reviewed venue:	3. Emergency Op Procedures N/A
Consideration of	N/A
previous risk ass	
Location Toilets	Nearest Public Toilets are within the Car Park
Location of Changing	N/A Individuals should wear appropriate clothing for activity/distance and should take into
Rooms	account any forecast weather conditions.
Location of nearest	All Riders should carry a mobile phone (if they have one), so that there is always at least one person able to make a call to the
Telephone & how to	emergency contact for a rider or to the emergency services (if required). The ride organiser should have a copy of the emergency
dial out	contact list.

1d First Aid						
Name of First Aider	There will be no form	al first aiders on Clu	b Rides, although m	any Ride Leaders have Tel No.		
(if available)	attended NRC sponsored First Aid training (and may carry a first aid kit). If there is an					
	incident a member of the group should contact the Emergency Services (as					
	appropriate).					
First Aid Kit	Available	No	Location:	N/A		

1e Person Conducting the Risk Assessment						
Date of risk	01-Mar-21					
Name	Newbury Road Club	Ride Organiser for event	Tel No.			
Signature			Date:			



- 1) Start Location a new start location for an event e.g. Burford Car Park, will REQUIRE a new risk assessment to be completed. These will form the basis for Approved start locations for the club.
- 2) The following will be DELEGATED to the pre-registration process, event communications and attendance registration processes (SPOND):

 All attendees MUST have pre-registered their details and In Case of Emergency contact (ICE) with SPOND so they are available to Ride
- Leaders/Organisers.
- The number of attendees and their names will be available from the event registration details
- The Ride Leader will be able to identify Minors and their Guardians from the event registration details
- The destination, digital route(s) and choice of cafe stop(s) to support size / number of groups will be published in the event
- Allocation of Riders to separate sub-groups and/or start points/times (to meet prevailing e.g. COVID regulations) will be communicated prior to the ride departing
- 3) On the day communication to attendees prior to the departure will be via SPOND our event management App. Ride leaders will be able to advise attendees of likely risks, changes to weather, changes to route, cafe, road works etc on the day, or to advise attendees to take extra precautions (food, clothing, suncream etc).
- 4) Ride Leaders will split Large groups into subgroups of approximateley 8 or less riders before departure, each with a nominated Ride Leader
- 5) Any guests (non-members) will be asked to pre-register via SPOND to join a ride event, although it is accepted that some guests may occassionally turn up

1a Club Official and	la Club Official and Riders								
Name of	Off- road cycle.								
Activity:									
D : (T)	A COLUMN	la	L	I	T				
Date / Time	As specified in SPOND	Start	Hermitage Village Hall, Pinewood Cres,						
of activity		Location	Hermitage, RG18 9WL						
Club Ride Group:	Available within Spond	Approx 25							
		Miles							
No Riders:	Available within Spond	Ability:	Dependent on length and pace of ride.	Any	Minors only allowed on rides				
			Groups selected on expected and known	Minors?	when accompanied by parent /				
			abilities.		guardian				
Club Official	Club Ride Organiser / Ride	Tel No:	Available within Spond	Minor	Available within Spond, together				
Managing Activity:	Leader on the day			Name(s)	with Guardian details				
5 5,	,								

Description/	Hermitage Village Hall, Pinewood Cres, Hermitage, RG18 9WL: This is a free car park just off the B4009 traveling North from
location start:	Hermitage. It is generally quiet in the evenings and accessed via a quiet road (Pinewood Crecent).
	This start point is close to the Hermitage to Hampstead Norreys cycle way (converted railway line) and local Byeways/Bridleways
	giving easy access to the north of the county (including the Ridgeway)
	The Car Park could support social distancing in future (if required)
	There may be more than one Ride Group. Participants will be asked to pre-register their intent to join a the ride via SPOND, and each
	Bids Committee with the same of the same and all arms in formally Control
Approximate	Proposed route distances will be published as part of pre-registration ride details in Spond.
length	
Approximate Height	Elevation gained will be be higher than a normal road cycle as this does take in climbs up and over the Ridgeway. Typically this is
Gained	greater than 1% of distance.
Other potential	Club Riders should take extra care when approaching pedestrians, horses, tractors, other slow moving vehicles, cars etc.
users of route:	
Consideration of	This is an off-road event, although it does take in some short sections of road. The Ridgeway, Brideways and Byeways in the area are a
previous risk ass	popular destination for many people including horse riders and walkers with dogs. Dogs are sometimes off leads and greater care
Emergency	This could be to the specified emergency contact and/or emergency services. The club recommends use of What3Words and/or GPS
Communication	coordinates to confirm location to emergency services.

1c Venue - to be com	1c Venue - to be completed if activity is occuring at a venue.							
Venue Name /	Hermitage Village Hall car park, Pinewood Cres, Hermitage, RG18 9WL							
Venue Contact	This will be the Club Ride Organiser - published before the specific ride date on the Ride Group lists							
Obtained and	N/A as this is a non-stop event. N/A N/A N/A N/A							
reviewed venue:	N/A							
Consideration of	N/A							
previous risk ass								
Location Toilets	None							
Location of Changing	N/A Individuals should wear appropriate clothing for activity/distance and should take into							
Rooms	account any forecast weather conditions.							
Location of nearest	All Riders should carry a mobile phone (if they have one), so that there is always at least one person able to make a call to the							
Telephone & how to	emergency contact for a rider or to the emergency services (if required). The ride organiser should have a copy of the emergency							
dial out	contact list							

1d First Aid										
Name of First Aider	me of First Aider There will be no formal first aiders on Club Rides, although many Ride Leaders have Tel No. 999									
(if available)	attended NRC sponso	attended NRC sponsored First Aid training (and may carry a first aid kit). If there is an								
	incident a member of	incident a member of the group should contact the Emergency Services (as								
	appropriate). It is rec	ommended that host	s should use the 'What	Words' app to						
	identify their location should an incident occur.									
First Aid Kit	Available	No	Location:	N/A						

1e Person Conducting the Risk Assessment						
Date of risk	04-Jul-23					
Name	Newbury Road Club	Ride Organiser for event:	Tel No.			
Signature			Date:			



- The key variables associated with the risk assessment and the way in which they will be dealt with are as follows:

 1) Start Location a new start location for an event e.g. Burford Car Park, will REQUIRE a new risk assessment to be completed. These will form the basis for Approved start locations for the club.

 2) The following will be DELEGATED to the pre-registration process, event communications and attendance registration processes (SPOND):
- All attendees MUST have pre-registered their details and In Case of Emergency contact (ICE) with SPOND so they are available to Ride Leaders/Organisers.
- The number of attendees and their names will be available from the event registration details
 The Ride Leader will be able to identify Minors and their Guardians from the event registration details
- $The \ destination, \ digital \ route(s) \ and \ choice \ of \ cafe \ stop(s) \ to \ support \ size \ / \ number \ of \ groups \ will \ be \ published \ in \ the \ event$
- Allocation of Riders to separate sub-groups and/or start points/times (to meet prevailing e.g. COVID regulations) will be communicated prior to the ride departing
- 3) On the day communication to attendees prior to the departure will be via SPOND our event management App. Ride leaders will be able to advise attendees of likely risks, changes to weather, changes to route, cafe, road works etc on the day, or to advise attendees to take extra precautions (food, clothing, suncream etc).
- 4) Ride Leaders will split Large groups into subgroups of approximateley 8 or less riders before departure, each with a nominated Ride Leader 5) Any guests (non-members) will be asked to pre-register via SPOND to join a ride event, although it is accepted that some guests may occassionally turn

Name of	Off- road cycle.							
Activity:	On root cycle.							
Date / Time of activity	As specified in SPOND	Start Location	Greenham Common, Pyle Hill Car Park, Burys Bank Road, Newbury					
Club Ride Group:	Available within Spond	Approx 25 Miles						
No Riders:	Available within Spond	Ability:	Dependent on length and pace of ride. Groups selected on expected and known abilities.	Any Minors?	Minors only allowed on rides when accompanied by parent / guardian			
Club Official Managing Activity:	Club Ride Organiser / Ride Leader on the day	Tel No:	Available within Spond	Minor Name(s)	Available within Spond, together with Guardian details			



Description/	Greenham Common, Pyle Hill Car Park, Burys Bank Road, Newbury: This is a free car park (with voluntary contributions meter) whicl
location start:	is just off and to the South of Burys Bank Road (near to the top of Greenham Road), and adjacent to the main gate to the north west
	of the common. It is generally used by walkers and cyclists to access the Common.
	There may be more than one Ride Group. Participants will be asked to pre-register their intent to join a the ride via SPOND, and each
	Ride Group will be split into sub-groups of the recommended group size (generally 8 or less). Please meet to the right of the car park
	entrance in the checkered area in front of the gates, so as not to obstruct the car park entrance.
	The Control of the state of the
Approximate	Proposed route distances will be published as part of pre-registration ride details in Spond.
length	
Approximate Height	Greenham is relatively flat with some good single track along the southern edge of the site. However rides going to/from Greenham
Gained	will involve some quite steep bridleways/byways if that is the chosen route.
Other potential	Club Riders should take extra care and lookout for pedestrians, dog-walkers (often without lead), horses, and free to roam cattle.
users of route:	
Consideration of	This is an off-road area, the Common is surrounded by busy roads with sweeping bends. Care must be taken when entering and
previous risk ass	particylarly when leaving the Common (at any of the gates)
Emergency	This could be to the specified emergency contact and/or emergency services. The club recommends use of What3Words and/or GPS
Communication	coordinates to confirm location to emergency services.

1c Venue - to be cor	npleted if activity is occuring at a venue.						
Venue Name /	reenham Common, Pyle Hill Car Park, Burys Bank Road, Newbury						
Venue Contact	his will be the Club Ride Organiser - published before the specific ride date on the Ride Group lists 17						
Obtained and	N/A as this is a non-stop event. N/A N/A N/A						
reviewed venue:	N/A						
Consideration of	N/A						
previous risk ass							
Location Toilets	None						
Location of	N/A Individuals should wear appropriate clothing for activity/distance and should take into						
Changing Rooms	account any forecast weather conditions.						
Location of nearest	All Riders should carry a mobile phone (if they have one), so that there is always at least one person able to make a call to the						
Telephone & how to	emergency contact for a rider or to the emergency services (if required). The ride organiser should have a copy of the emergency						
dial out	contact list.						

1d First Aid										
Name of First Aider	There will be no formal first aiders on Club Rides, although many Ride Leaders have Tel No. 999									
(if available)	attended NRC sponsored First Aid training (and may carry a first aid kit). If there is an									
	incident a member of the group should contact the Emergency Services (as									
	appropriate). It is recommended that hosts should use the 'What3Words' app to									
	identify their location should an incident occur									
First Aid Kit	Available	No	Location:	N/A						

1e Person Conducting the Risk Assessment						
23-08-23						
Newbury Road Club	Ride Organiser for event:	Tel No.				
nature Date:						
	23-08-23	23-08-23	23-08-23 Newbury Road Club Ride Organiser for event: Tel No.			

General Risk Assessment - Newbury Club Rides

2a R	isk Assessmen	t						2b Review & Implement
ID	Location of Hazard	Description of Hazard	People at Risk (coaches, officials, cyclists, other road	Level of Risk (H, M, L)	Advice Required / Who can provide?	Resolution / Action	Implemented by	MM/DD/YYYY
1	Pre-ride	Riders attending a ride that is much longer / more difficult than expected, or that are too demanding for their level of fitness. Offroad cycling requires a greater level of bike handling capability and is generally a function of speed.	All attendees: new or experienced with group	М	1. All rides should have a predetermined start time and route that is communicated to attendees, with an indication of length, elevation gained and target speed, to aid new attendees on a ride. 2. Off-road cycling hazards to be briefed and ride to be kept within the groups capability.	To be communicated in Club Ride Guidance and as part of pre-registration	ride are provided. Sign-	04/05/2021 To be implemented prior to each ride event.
2		People attending a ride without appropriate preparation and equipment	All attendees. Riders must not attend rides without understanding the pre-requisits for ride: Equipment: helmet, inner tubes, pump, tools etc Suitable clothing appropriate to weather forecast Adequate food/drink for ride	L		pre-registration must include a sign-off on the individual's obligation to safeguard themselves and others. It is recommended (but not a requirement) that all cyclists have personal liability insurance	Sign-off in pre- registration Website has advice for new cyclists	11/6/2020 Update to old and new website
3		Riders attending with unsafe cycling equipment	All attendees, but particularly new riders	М	Responsibility for attending a club ride lies with the individual, but guidance should be given to attendees if a problem is identified	Anybody turning up with an obviously unsafe cycle should be made aware of the issue and not be allowed on the club ride	•	11/6/2020 Part of Spond Event Acceptance

4	attending a club ride	Minors and parents/guardians. No minors can attend a club ride without a parent/guardian. ¹	М	Ride difficulty should be discussed with Parent.	Pre-registration should include an age check and a field for parent/ guardian name.	pre-registration	11/6/2020 Guardian approval process in Spond Event Acceptance. 04/07/2023 Club Welfare Officer manages Parent Consent forms. Arrangements in place for all 12 to 18 year olds. At present the Club cannot accept any 12 to 15 year olds without a parent or guardian present on a ride/event.
5	Issues arising due to poor planning or attendees not being aware of cycling best practice.	All riders	L	Follow Best Practice for Club Rides on public highway (based on British Cycling & Cycling UK guidance). Enure that route is published for rides at preregistration	Ensure this guidance is visible on club website	Spond Training and Guide provided on how to plan and lead rides: - How to Organise Club Rides with Spond v1.docx - Things to Consider When Planning Rides.docx	3/3/2021 Complete NRC Ride Etiquette published on website https://www.newburyroadclub. co.uk/ files/ugd/31f087 236f1 2f0a9db48e1b131c965ec20591 6.pdf Best Practice included in NRC Ride Leader Training materials.
6		,	H as this can cause serious injury	New riders should be given advice on hand signals and calls to be used within group	Guidance for Group riding to be provided on website, and senior rider to welcome rider and provide verbal advice. Hand and Verbal signals covered in NRC Ride Leader Training.	on website John Murrell / Dave Martin	3/3/2021 Complete Included in NRC Ride Leader Training materials.
7	Riders being dropped or separated from group	All riders	М	The Ride Group should ensure that nobody is left on their own.	This should be prominent in Best Practice documentation and covered in NRC Ride Leader Training.	Supplementary Guidance for Rides	8/2/2020 Complete Included in NRC Ride Leader Training materials.

8	Incidents occur during ride: e.g. puncture, mechanical problems, changes in environmental conditions	All riders	Н	All riders are advised / instructed to carry equipment for running maintenance e.g. puncture repair kit, tyre boot,	The ride organiser / ride leader or another experienced rider within the group will assist the less experienced riders	Supplementary Guidance for Rides, and guidance to ride leaders	8/2/2020 Complete Included in NRC Ride Leader
9	Accident involving one or more members of group	All riders	Н	tubeless kit, inner tube, tools etc. All riders are advised / instructed to carry a charged mobile phone in	with repair A member of the group should assess whether to call emergency services.	· ·	Training materials. 8/2/2020 Complete
				the event that emergency services are required	The club recommends use of What3Words and/or GPS coord to confirm location to emergency services. This should be added to club ride guidance.		Included in NRC Ride Leader Training materials.
10	Steep descents, Debris in road, Gravel in road, Uneven road surface, Pot holes, Busy Roads	All Riders	М	Understanding route, all ride leaders to call out known hazards to group. All riders in group to be made aware they have a responsibility to flag hazards to others.	All Riders at head of group to call out hazards and provide hand signals.		12/04/2021 Complete Included in NRC Ride Leader Training materials.

11	Off-Road Cycling Horses, Deep wheel ruts, Overgrown hedges, Walkers and dogs, Barbed wire fencing, Large stones and tree debris on route, Other cyclists, Tree Roots and Brambles	All riders and other route users	M	Communication from lead rider.	1. The ride speed should take into account of the hazards and other users on the route. 2. It is important that communications are transferred back through the group. 3. Greater separation of riders is required to ensure effective response to hazards. 4. Race horses are extremely nervous when cyclists approach. The cycle group should stop and wait. 5. Dogs are sometimes off lead and are unpredictable. Slow down and take extra care.	Rider at the head of the group.	04/05/2021 To be briefed at start of ride.
12	Attendees leaving cycles unlocked at Café stop	All attendees	M Theft is a risk when leaving cycles unattended, however Club Ride stops tend to be in smaller towns and more		Add recommendation for attendees to carry a lock to the club ride guidance	Website Rides section has What kit will I need to bring?	Jan 2021 Complete 04/05/2021 Off-road cycling of shorter distances during the evening do not have cafe stops but may include pub stops
13			remote villages				
14							

2a F	tisk Assessment							2b Review &
ID	Location of Hazard		People at Risk (coaches, officials, cyclists, other road users)	Level of Risk (H, M, L)	Advice Required / Who can provide?	Resolution / Action	Implemented by	Implement MM/DD/YYYY
1	Pre-ride	To avoid too many riders arriving at start point unable to maintain social distancing	,	L		pre-registration required prior to ride, to establish potential number of attendees and Identify number of groups required to meet Gov guidlines	Sign-off in pre- registration Chris Matthews / Dave Martin	8/2/2020Complete
2		Riders attending rides without understanding their responsibilities / obligations to one another	All attendees.	L		pre-registration must have a sign-off on individuals obligations to safeguard themselves / others	Chris Matthews / Dave Martin	8/2/2020Complete
3	Start Location	Pre-ride meet-up location area not large enough to accommodate attendees with social distancing	All attendees	L, as venue is outdoors and care can be taken in choosing suitable venue		Agree location points for congregating club rides, AND stagger start times to reduce numbers	Chris Matthews / Dave Martin	8/2/2020Complete
4		Large numbers of attendees unsure where to stand or who to go with potentially contravening social distancing	All attendees	М	Attendees need to know which Group they are in so they can congregate promptly, be briefed and then each group can depart quickly to minimise risk of transmission.	Pre-registered attendees will be allocated to ride groups, and these will be published on-line with the name of the attendee's ride organiser & location.	Chris Matthews / Dave Martin	8/2/2020Complete
5		Insufficient club ride groups/meeting points to accommodate unexpected additional people putting pressure on social distancing	Attendees who didn't pre register for ride turn up at start time/location	H, risk that Groups could exceed 6		Unexpected attendees may be allocated a group if they are known and there are spare places, otherwise will be turned away and advised to pre-register next time.	Detailed in COVID-19 Supplementary Guidance for NRC Club Runs	8/2/2020Complete
6		People attending rides without giving contact and trace details	Attendees that haven't pre- registered or are new to club who aren't pre-allocated a place on a ride	M		Such attendees will NOT be accepted on a ride and advised to register in future. [Collecting details via a paper form on day will be considered, BUT poses hygiene, data management and potential group issues]	Detailed in COVID-19 Supplementary Guidance for NRC Club Runs	8/2/2020Complete
7	Riding	_	All riders are responsible for their behaviour, but should be made aware of British Cycling best practice			Particular attention should be given to when the group stops either at junctions or at safe places along road.	Reminder captured in ride briefing notes	8/2/2020Complete
8		Incidents occur during ride: e.g. puncture, mechanical problems, changes in environmental conditions	All riders		Guidance on social distancing and use of masks/gloves when providing assistance	The ride organiser or another experienced rider will assist the less experienced riders with repair	19 Supplementary	8/2/2020Complete
9		Accident involving one or more members of group	All riders		Guidance on social distancing and use of masks/gloves when providing assistance	A member of the group should assess whether to call emergency services.	Following a ride, any accidents should be communicated to the ride organiser. Captured in ride briefing.	8/2/2020Complete
10	Cafe Stop		All riders should use a mask when entering the coffee shop. Recommendation is to sit outside wherever possible.	M, it will be attendees responsibility to be COVID safe when visiting a cafe		This must be clear in guidance and briefing	Captured in Covid- 19 Supplementary Guidance for NRC Club Runs	8/2/2020Complete
11		stop risking hygiene and social distancing	Club ride attendees must follow all requests to use any one-way entry/exits, markings on floor, use of sanitisers etc in line with Gov guidance.	М		Observation of local café procedures must be clear in guidance and briefing.	19 Supplementary Guidance for NRC Club Runs	8/2/2020Complete
12			All Group rides planning to stop at café venue	М	It may be necessary to contact the café in advance to ensure that they can manage the proposed numbers	The ride organiser must consider the size of the proposed café venue following completion of preregistration. If numbers dictate, it may be necessary for different groups to go to different cafes.	Captured in Covid- 19 Supplementary Guidance for NRC Club Runs	8/4/2020Complete

Club Name:	•	Assessment Completed by (name / role):
Newbury Road Club (NRC)		D Martin on behalf of NRC Committee
Club Address		Date Completed
		28/07/2020
	4	

Functional Area	Description of the Risk				Level of risk (pre-control)		Controls to reduce the Risk (The use of PPE is to be considered a last resort when all other controls have been exhausted)			vel of st-con		Action Progress			Relevance	Notes to assist in com
	P = Participant / C = Coach or Volunteer / G = General Public	P	С	Н	N	1 1	H = Hig	H = High / M = Medium / L = Low H M L Who When		When (due)	Complete (date)					
n all cases if attend	ding an existing facility for your activity ensure the facility operators h	ave cor	nplet	ed a c	ovid		cific risk assessment and tha	t you have been given a copy to understand	d the	extra	contro					
Pre-Activity	People not receiving appropriate and accurate information in advance of attending an activity	•		•	•		Activity guidelines develop	ed and tested with sample of participants to	•	•	•				Yes	Consideration is needed as to how partic
Communication	Activity guidelines not understood and adhered to by participants	•	• •	•	•	•	ensure understandir	ng and appropriate use of terminology	•	•	•				Yes	'sign on' for the event. If a paper based so then further risks and hazards will need to
	People gathering, queuing in a confined space and unable to maintain social distancing protocols	•		•	•	•	Registration system and Onli	ne payment system in place for all activities	•	•	•				Yes	controlled. You also need to consider how acknowledgement from participants rega specific statements contained within the
	Handling of cash and pens will increase likelihood of transmission	•	. •	•	•		negistration system and only	ne payment system in place for an activities	•	•	•				N/A	Handled by on-line pre-registration.
Area of Activity / Led Ride Route	Secure storage of personal belongings creating potential for transfer and migration of disease	•	•	•	•		All participants notified to stopossible.	ore personal effects in locked vehicles where	•	•	•				N/A	
nide noute	Activity area lacking appropriate spacing giving limited opportunity for social distancing	•		•		,	Adapt activities to meet social of activity can and can not ta	al distancing requirements. Consider what typo ke place during this time		•	•				Yes	Staggered start times and separated ride briefing and implementation of smaller ri
	Clear routes to and from activity areas not clearly defined	•	•	•	•		When planning sessions thin activity. Consider potential b	k how riders maybe able to enter and exit each ottle necks in courses.	•	•	•				N/A	
	Riders failing to maintain correct distance during activity	•	•	•	•			he riders may bunch together, insert lefore this and an alternative line around it	•	•	•				N/A	
Task (activities)	Activities which produce direct or indirect contact between riders	•		•	•		Avoid activities such as bottle	e pass, high fives, bunch riding	•	•	•				Yes	Covered by Briefing
	Failing to maintain correct social distance during activity	•		•	•	,	delivers instructions and feed	as for riders to gather whilst the activity lead dback, ensuring correct distancing. Avoid ccidents is higher, or manipulate the area and	•	•	•				Yes	Specific challenges at road junctions, who communication for social distancing will I
Loan equipment	Risk of transmission from loan equipment not being suitably cleaned between use	•	•	•		,	Ensure cleaning regime is cre transmission of infections	ated and applied to ensure reduction of	•	•	•				N/A	If your activities involve the loan of equip reference the cleaning regime for the equip measures that will be used to protect the cleaning. If parents / participants are clear guidance will need to be given

rticipants will register and d system is to be utilised d to managed and how you will get egarding the covid 19 the sign on guidance

ide start locations. pre-ride r ride groups.

vhere strong ill be required

uipment you will need to equipment and the the person doing the cleaning loan equipment

Volunteers &	Volunteers coming in to close contact with participants and spectators	•	•	•	•	•	•	Areas for volunteers clearly marked to maintain suitable social distancing measures	N/A
Coaches	Volunteers who would be classed 'at risk' attending the event	•	•	•	•	•	•	All volunteers to be reminded of their obligation to self certify suitability to attend the activity, and to notify the club as soon as possible should they feel unsure or are developing symptoms in line with current NHS guidance	N/A Obligations covered by sig
	First Aid provision unable to exercise correct treatment protocols in line with guidance	•	•	•	•	•	•	Ensure first aid provision is correctly qualified and has the necessary additional PPE and supplies to deal with potential covid infected participants	N/A Individuals will be request
	First aid provision unaware of protocols and actions should a person present with acute signs of covid 19 infection		•	•	•	•	•	Club to ensure first aider is conversant with current NHS guidance on the management of individuals presenting with covid 19 symptoms	N/A Obligations covered by sig gloves to be used by anybo
First Aid Provision	First Aid certificate expires during covid period and is unable to be refreshed	•	•	•	•	•	•	Verify that first aid cert is within existing guidelines (with extension)	N/A
	The requirement to undertake first aid	•	•	•	•	•	•	Ensure that the location and activities used are comfortably within the participants capabilities	N/A
Emergency services response	All activity volunteers unaware of the actions to be taken in an emergency requiring attendance of the emergency services	•	•	•	•	•	•	All activity volunteers to be briefed on the actions to be taken should the emergency services attend. Access / Exit points to be clearly identified and controlled to ensure these are clear at all times. Nominated person to assist Emergency services, if required	N/A This refers to an activity le
	participants and spectators sharing food and drink increasing the cross contamination potential	•	•	•	•	•	•	At time of booking attendees will be notified of no food or drink provision being available, with advise to bring sufficient supplies for the activity	N/A Club Run sign on should ac sufficient with equipment
spectators / Parents / Other users	Parents congregating, or impeding the activity	•	•	•	•	•	•	Designated viewing area to be marked out with social distancing marking as per current government guidelines	N/A No
	Participants and parents congregating in parking areas due to high numbers	•	•	•	•	•	•	All sessions separated by a suitable time gap to allow access and egress safely from parking areas	N/A Might be relevant for Awa
	gathering of people within a confined space increasing the risk of infection and preventing social distancing protocols	•	•	•	•	•	•	All common areas to be secured and considered non-accessible	N/A It is recommended that op not used wherever possibl
Shared Facilities	Changing and showering facilities creating confined space with no social distancing measures increasing the likelihood of infection		•		•	•	•	All common changing areas to be secured to prevent use or access. All participants to be instructed to attend correctly dressed for the activity and to then travel home prior to showering etc.	N/A area, consider this within the distancing measures are considered.
	Toilets creating confined space with many touch points to increase potential for infection	•	•	•	•	•	•	Controlled access to toilet facilities to maintain low numbers to enable correct social distancing. Cleaning regime to be applied throughout the day with extra attention given to common touch points	N/A

Obligations covered by sign-on procedure
Individuals will be requested to bring their own PPE on rides
Obligations covered by sign-on procedure. Face coverings and gloves to be used by anybody providing assistance.
QUESTION - will there be a first aid kit made available?
This refers to an activity led at a facility
Club Run sign on should advise that attendees should be self sufficient with equipment and adequate food/drink
No
Might be relevant for Away Rides
It is recommended that open communal areas be secured and not used wherever possible. Should you wish to make use of an area, consider this within the risk assessment and ensure social distancing measures are considered

	Equipment not being checked prior to use in line with existing standard practice due to fears of contamination	•	•	•	•				Ask participants to undertake own checks, under supervision / use effective hand hygeine and social distancing to check bikes, helmets and equipment		•	•		Yes
Equipment	Repairs to equipment required during activity	•	•	•	•	•	•	•	Leader to be suitably qualified to undertake repair. Repair to be undertaken in line with effective hand hygiene and social distancing requirements	•	•	•		Yes
	Use of specialist emergency equipment	•	•	•	•	•	•		Replace group shelter with individual bivvy bags; ensure that riders have their own spare clothing, waterproofs and personal medical requirements	•	•	•		N/A

Covered by pre-registration and briefing procedure	
Anybody giving assistance must follow hygeine and social distancing (mask and gloves)	

Covid 19 Supplementary Risk Assessment - Guidance on completion

The covid 19 template document contains some of the more common hazards and risks identified and helps you to understand how the document is completed. There are also notes alongside each area guiding your consideration on what is required on the document and how to complete it.

In all cases the document will need to be amended to reflect your individual activity or situation. This can be achieved by the addition of further lines or the deletion of risks and control measures that are not suitable.

Functional Area	The general area the risk or hazard would fall into
Description of the Risk	This is used to describe the risk / issue and the potential outcomes from lack of management of that risk. Consider all areas of the activity, ensure you encapsulate your activity and the event in full
Who is at Risk	Those who will be impacted by the risk, whether that be participants, volunteers or the General Public
Level of risk (pre-control)	In your opinion what is the potential for your identified risk or hazard to cause harm from low to high
Controls to reduce the Risk (The use of PPE is to be considered a last resort when all other controls have been exhausted)	What controls are you going to put in place and how will they be managed to ensure a consistent control of the risk or hazard
Level of risk (post-control)	In your opinion following your control measures what is the potential for your identified risk or hazard to cause harm from low to high
Action Progress	This is where you identify who is responsible for the control measure, when they are expected to complete the task by and the date they implement the controls. If the control requires continuous monitoring then identify this with the word 'ongoing'